


Town of Trumbull, CT

Copyright © 2012 by Richard W. White




Index 1 Town of Trumbull, CT



Copyright © 2012 by Richard W. White



Index 2 Town of Trumbull, CT




Copyright © 2012 by Richard W. White



September 17, 2012 D:\Data\Trumbull\Projects\Planning\plan_flood_part_b.mxd

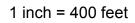


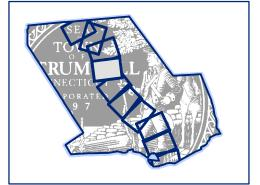


Copyright © 2012 by Richard W. White



Index 4 Town of Trumbull, CT






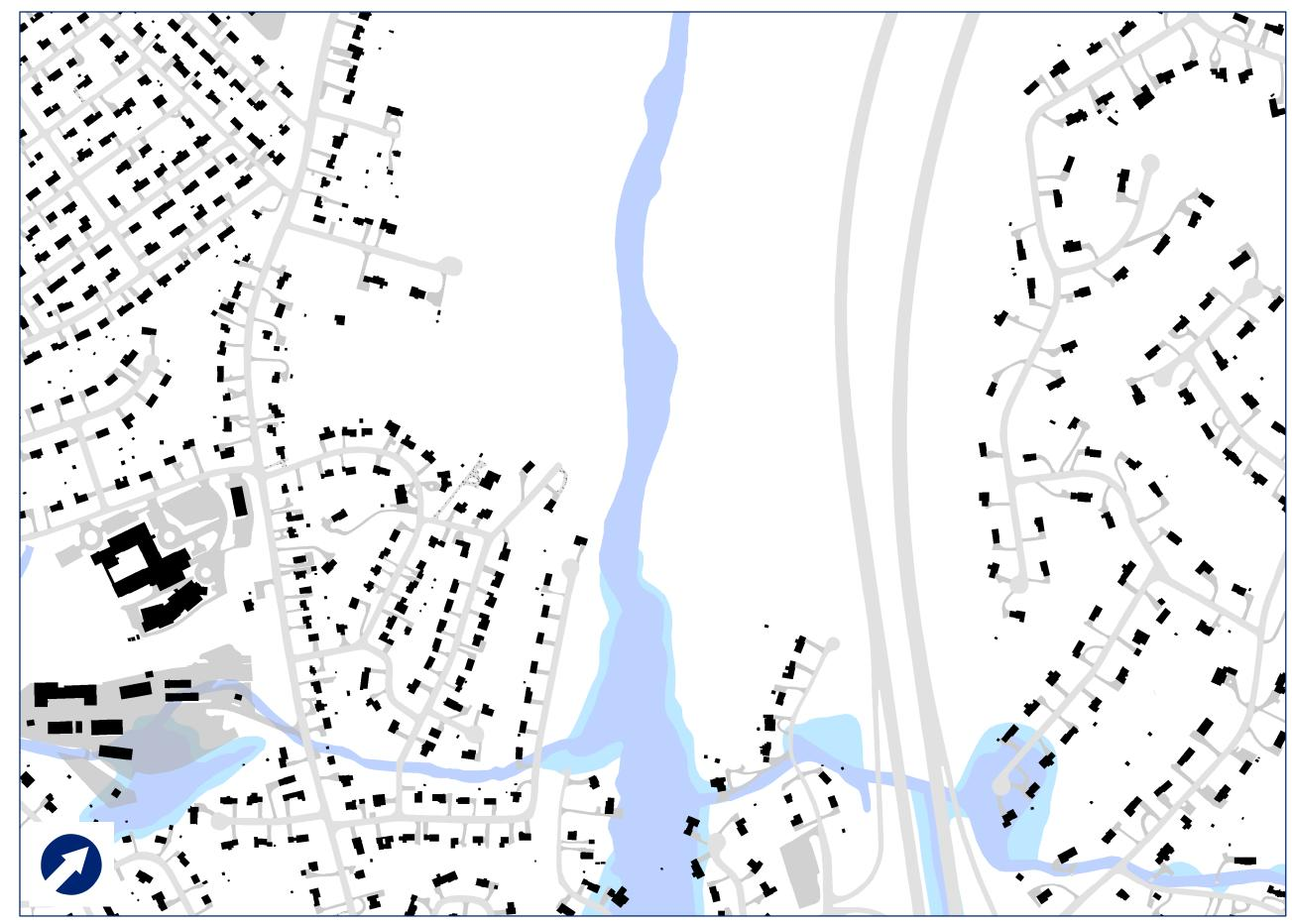
Copyright © 2012 by Richard W. White



Index 5 Town of Trumbull, CT




Copyright © 2012 by Richard W. White



September 17, 2012 D:\Data\Trumbull\Projects\Planning\plan_flood_part_b.mxd

Index 6 Town of Trumbull, CT



Copyright © 2012 by Richard W. White

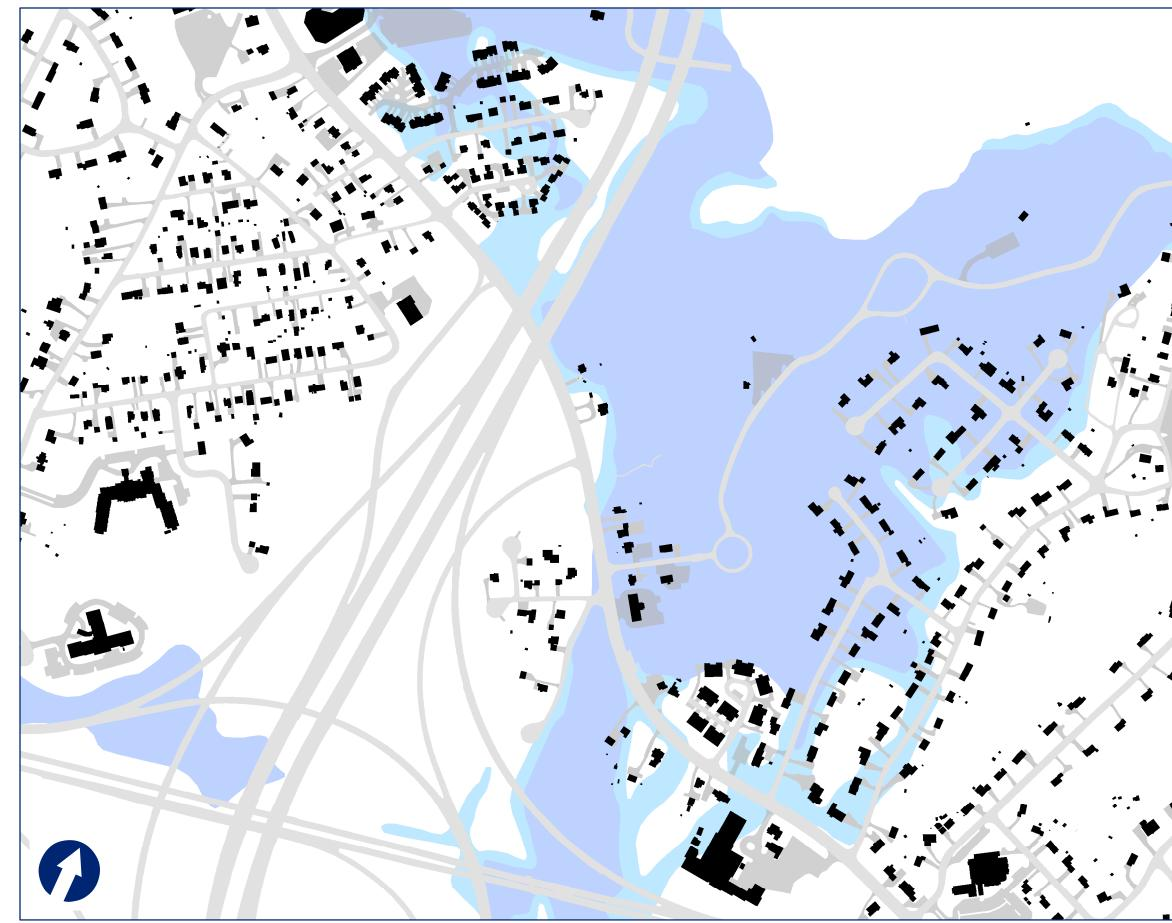


Index 7 Town of Trumbull, CT

RUMBULL NECTION TO PORATE 9 7


1 inch = 400 feet

Copyright © 2012 by Richard W. White

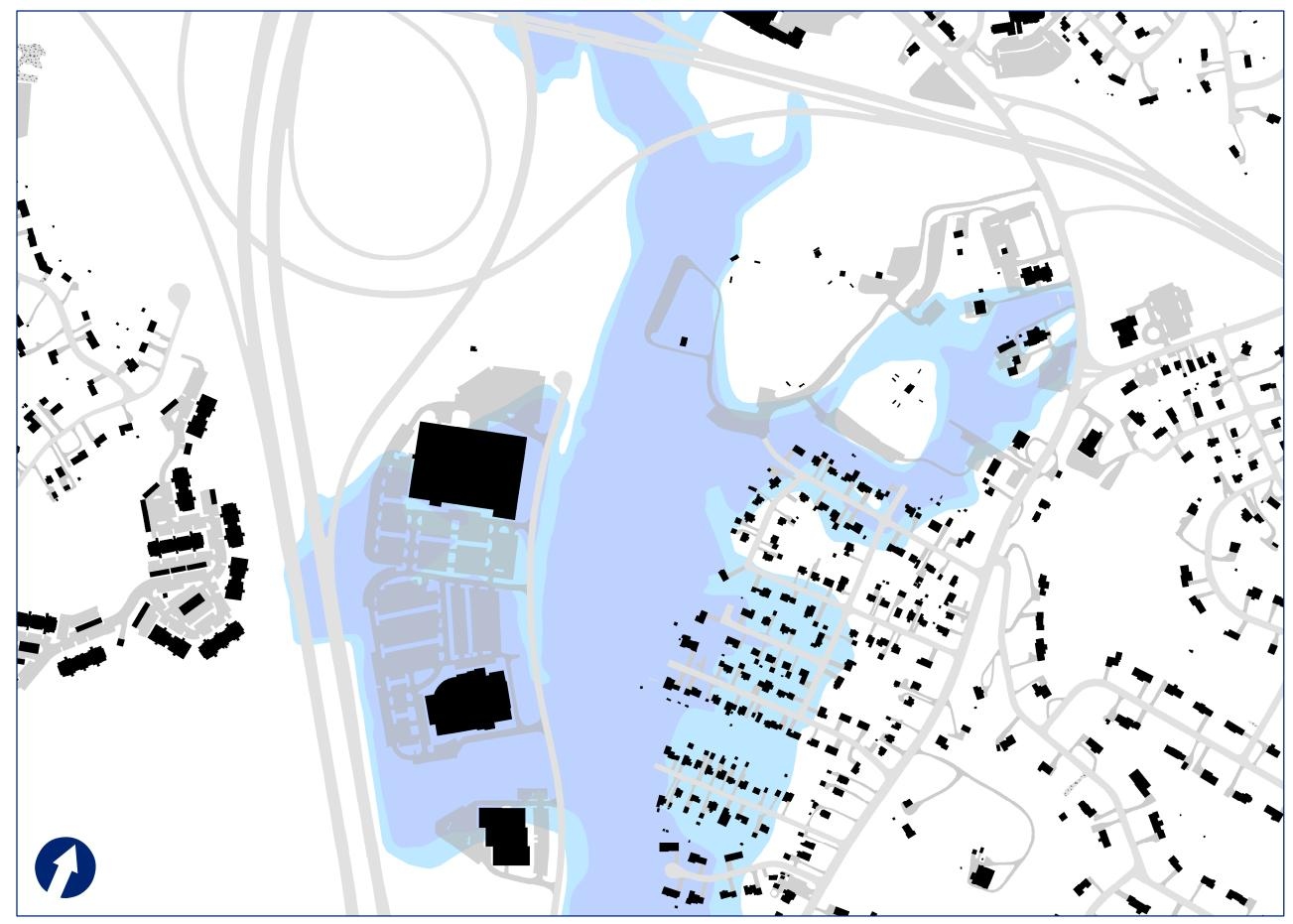


Index 8 Town of Trumbull, CT






Copyright © 2012 by Richard W. White



Index 9 Town of Trumbull, CT




Copyright © 2012 by Richard W. White





Index 10 Town of Trumbull, CT





Copyright © 2012 by Richard W. White